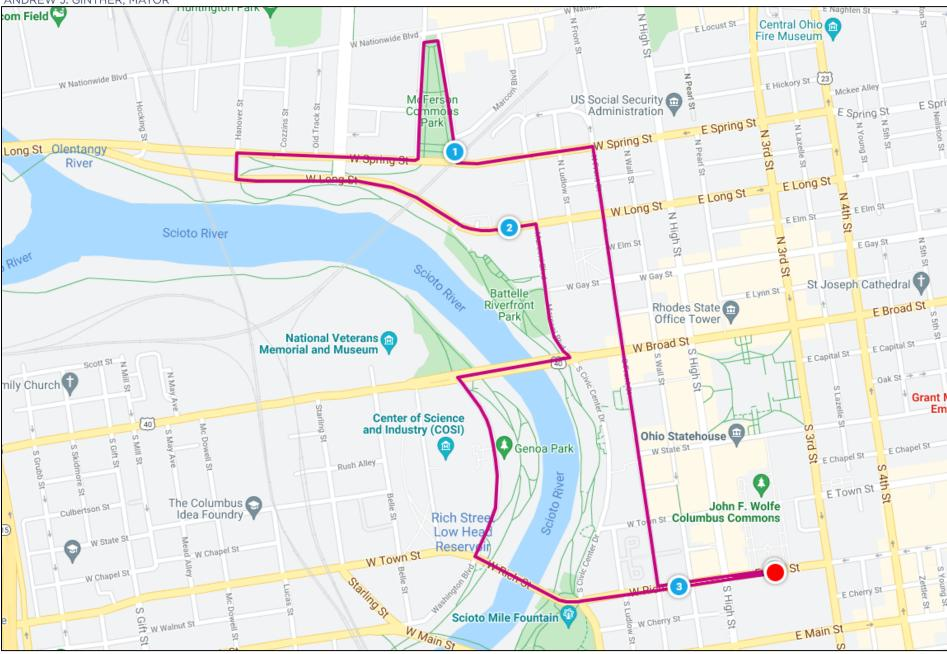
THE CITY OF COLUMBUS ANDREW J. GINTHER, MAYOR

Columbus Commons 1 3.1 Miles



Course Capacity: 10,000

Exit the Columbus Commons on Rich St Head west on Rich St Turn right (north) on Front St Turn left (west) on Spring St Turn right (north) on West St Turn left (west) on the sidewalk at the north end of McFerson Commons, staying off of Nationwide Blvd Turn left (south) on John H McConnell Blvd using the east side of the street Turn right (west) on Spring St Turn left (south) on Hanover St Turn left (east) on Long St Turn right (south) on Marconi Blvd Turn right (west) on Broad St across the bridge Turn left (south) on Washington Blvd Turn Left (east) across the Rich/Town Bridge Continue on Rich St back to Columbus Commons

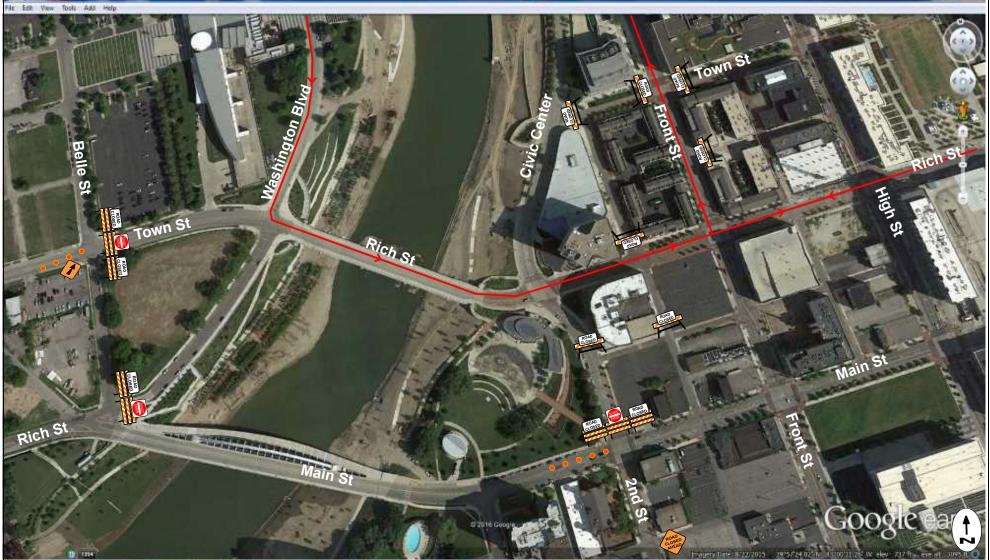


Devices:

- 3 'Road Closed Ahead' Signs
- 2 Diagonal Arrow (OW-138) signs
- 9 10' Type III Barricaeds
- 16 'Road Closed' signs
- 3 'Do Not Enter' signs10 Type I Block Party Barricades
- 2 Flashing Arrow Panels
- ~ 70 28" Cones with reflectors

Instructions:

Close South bound curb lane of 3rd St @ Rich St - 10 Cones Close 2 West bound lanes of Rich St between 3rd and 4th - 20 Cones Close North bound left lane of High St @ Main St - 10 Cones Close North bound left turn lane of Front St @ Main - 10 Cones Close East bound left turn lane of Main St @ Front St - 10 Cones Close East bound left turn lane of Main St @ High St - 10 Cones

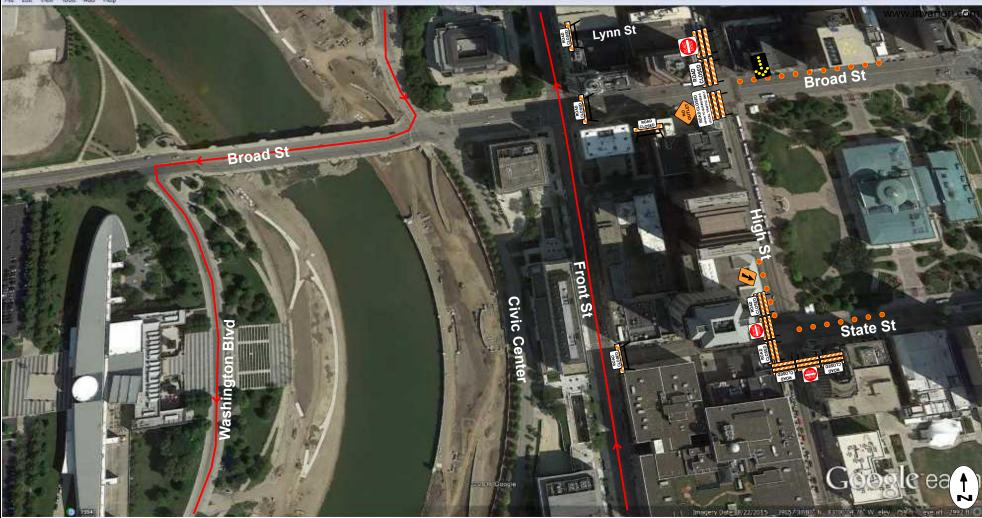


Devices:

8 10' Type III Barricades
12 'Road Closed' signs
3 'Do Not Enter' signs
1 'Road Closed Ahead' signs
7 Type I Block Party barricades
1 Diagonal Arrow sign (OW-138)
~ 20 Cones

Instructions:

Close the East bound through lane of Town St at Belle St - 10 cones Close the East bound left turn lane of Main St at 2nd St - 10 cones



Devices:

- 9 10' Type III Barricades
- 9 'Road Closed' signs
- 3 'Do Not Enter' signs
- 1 'No Outlet' sign
- 1 'Road Closed, Open to Businesses,Local Traffic Only' sign
- 4 Type I block Party Barricades
- 1 Flashing Arrow Panel
- 1 Diagonal Arrow sign (OW-138)
- ~ 50 Cones

Instructions:

Close the West bound left turn lane of State St at High St - 10 cones Close the West bound curb lane of Broad St between 3rd and High - 20 cones Close South Bound curb lane of High St @ State St ~ 20 cones



Devices:

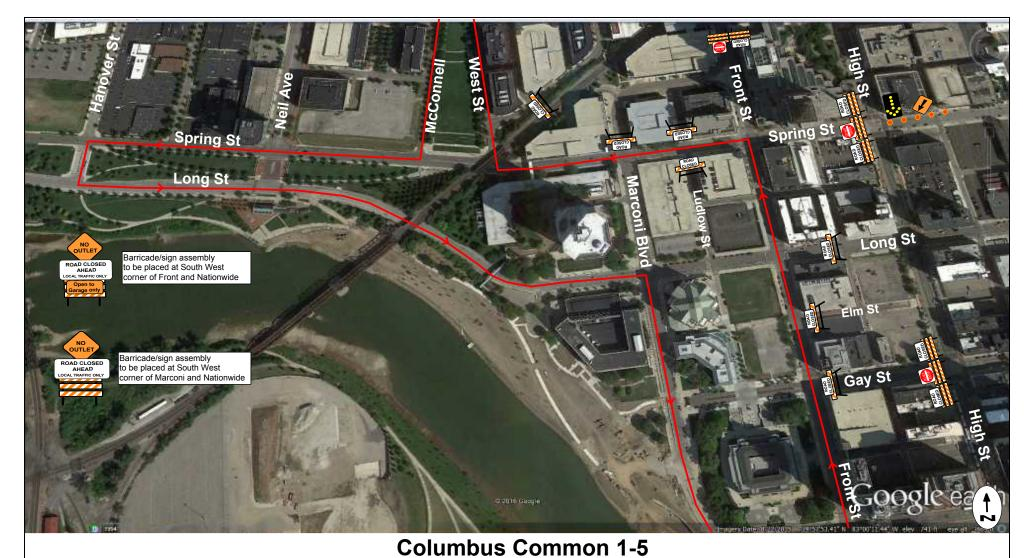
- 3 10' Type III Barricades
- 1 Type I Block Party barricades 3 'Road Closed' signs

- 1 'Do Not Enter' signs 1 'Left Lane Closed Ahead' sign
- 1 'Road Closed Ahead' sign
- 1 Flashing Arrow Panel
- ~ 50 Cones

Instructions:

Close the East bound Left lane of Broad St between the railroad and Starling - 20 cones Close the North bound right turn lane of Starling at Broad St - 15 cones Close the North bound right turn lane of Belle at Broad St - 15 cones

www.invarion.com



Devices:

- 8 10' Type III Barricades
- 2 6' Type III Barricades
- 7 Type I Block Party barricades
- 12 'Road Closed' signs
- 2 'Do Not Enter' signs
- 1 Diagonal arrow sign (OW-138)
- 2 'No Outlet' signs
- 2 'Road Close Ahead, Local Traffic Only' signs
- 1 'Open to Garage' sign
- 1 Flashing Arrow Panel
- ~ 20 cones

Instructions:

Instructions:

Close the West bound curb lane and bike lane of Spring St between 3rd and High - 20 cones



Devices:

- 3 10' Type III Barricades
- 3 6' Type III Barricades
- 7 Type I Block Party barricades
- 9 'Road Closed' signs
- 1 'Do Not Enter' signs
- 2 'Road Closed Ahead, Local Traffic Only' signs
- 2 'No Outlet' Signs
- 1 'Open to garage, Residences, Businesses' sign
- 3 Diagonal arrow sign (OW-138)
- 2 Flashing Arrow Panel
- 1 One Way sign
- 1 'Keep Right' sign
- ~ 170 Cones

Columbus Commons 1-6

Instructions:

Close the 2 East bound lanes of Long St between 315 and Hocking - 100 cones Close the South bound curb lane of Neil Av between Brodbelt and Nationwide - 20 cones Close the inside (left) Southbound left turn lane of Neil between Brodbelt and Nationwide - 20 cones Run fencing or bike racks down the center line of McConnell from Nationwide to New Public 42" Grabber cones may be substituted for smaller races. Please consult with City to determine methods Run cones in a radius at Neil and Spring to direct any traffic to the alley along side Northbank Condos. ~ 20 cones invarion.com

Close the West bound Left turn lane on Nationwide @ Neil ~10 cones

- If there are too many participants to safely use park property only between West and McConnell then a right lane closure will be needed on Nationwide Blvd. This would include 30 cones,
- a Flashing Arrow Panel, and a 'Right Lane Closed Ahead' sign.