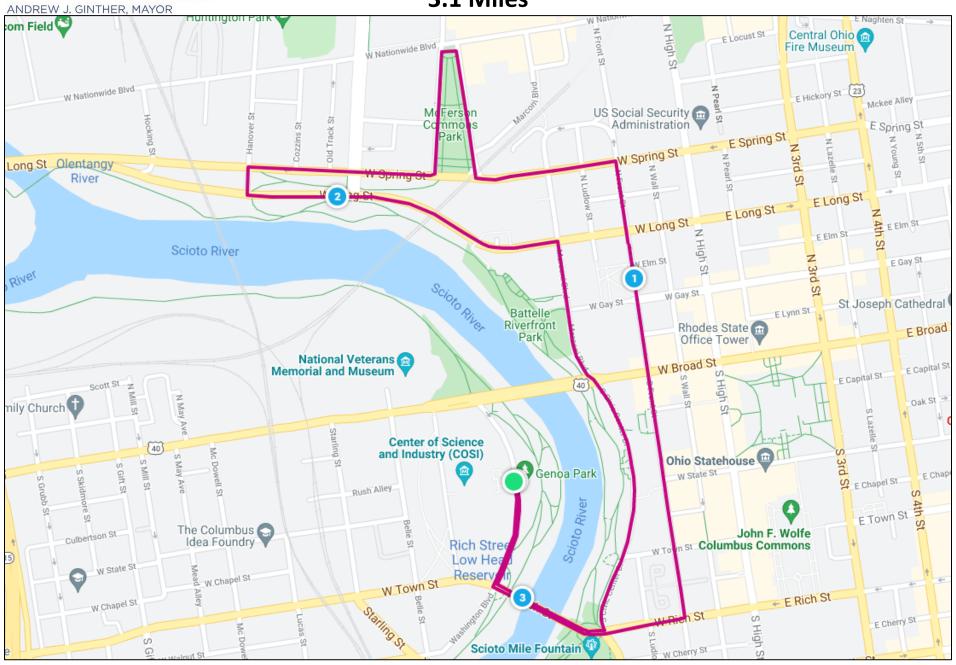


Genoa Park 5 3.1 Miles

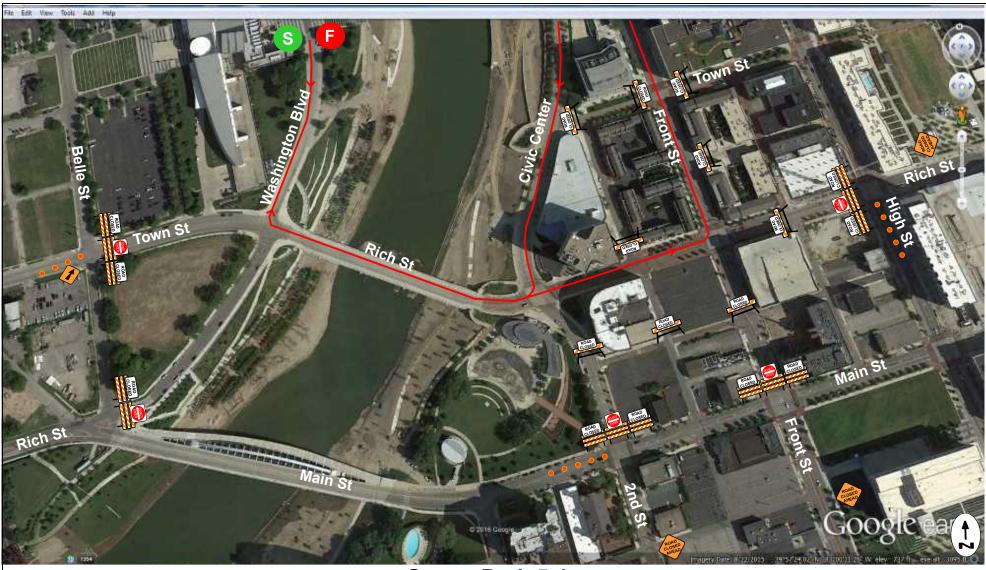


Course Capacity: 10,000

Genoa Park 5

Start on Washington Blvd at Genoa Park Head south on Washington Blvd Turn left (east) on the Rich/Town Bridge Continue east on Rich St Turn left (north) on Front St Turn left (west) on Spring St Turn right (north) on West St Turn left (west) on the sidewalk at the north end of McFerson Commons, staying off of Nationwide Blvd Turn left (south) on John H McConnell Blvd using the east side of the street Turn right (west) on Spring St Turn left (south) on Hanover St Turn left (east) on Long St Turn right (south) on Marconi Blvd Continue south on Civic Center Dr Turn right (west) on the Rich/Town Bridge Turn right (north) on Washington Blvd and end back at Genoa Park

Course Capacity: 10,000



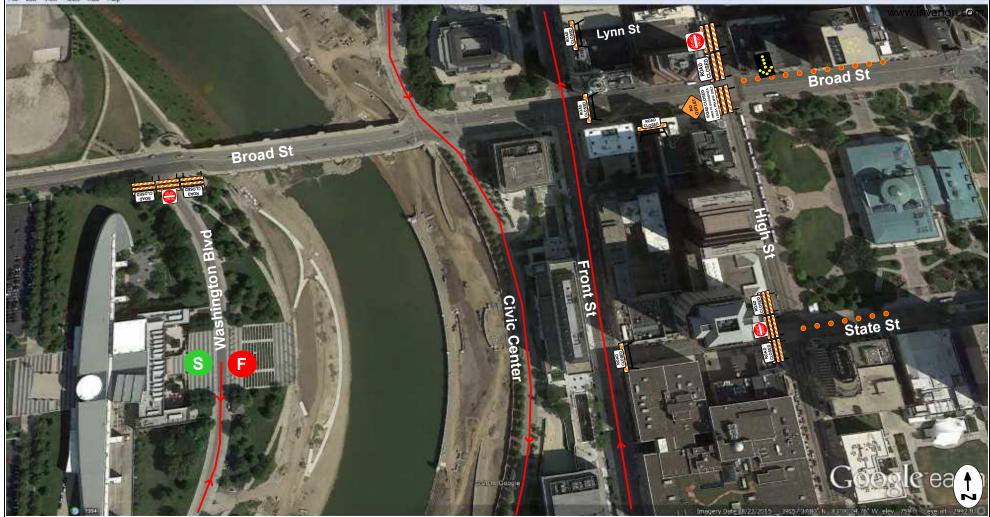
Genoa Park 5-1

Devices:

- 14 10' Type III Barricades
- 18 'Road Closed' signs
- 5 'Do Not Enter' signs
- 3 'Road Closed Ahead' signs
- 9 Type I Block Party barricades
- 1 Diagonal Arrow sign (OW-138)
- ~ 40 Cones

Instructions:

Close the East bound through lane of Town St at Belle St - 10 cones Close the East bound left turn lane of Main St at 2nd St - 10 cones Close North Bound Left Turn Lane of High St @ Rich St - 20 cones




Genoa Park 5-2

Devices:

- 9 10' Type III Barricades
- 9 'Road Closed' signs
- 3 'Do Not Enter' signs
- 1 'No Outlet' sign
- 1 'Road Closed, Open to Businesses, Local Traffic Only' sign
- 4 Type I block Party Barricades
- 1 Flashing Arrow Panel
- ~ 30 Cones

Instructions:

Close the West bound left turn lane of State St at High St - 10 cones Close the West bound curb lane of Broad St between 3rd and High - 20 cones



Genoa Park 5-3

Devices:

- 3 10' Type III Barricades
- 1 Type I Block Party barricades3 'Road Closed' signs

- 1 'Do Not Enter' signs
 1 'Left Lane Closed Ahead' sign
- 1 'Road Closed Ahead' sign
- 1 Flashing Arrow Panel
- ~ 50 Cones

Instructions:

Close the East bound Left lane of Broad St between the railroad and Starling - 20 cones Close the North bound right turn lane of Starling at Broad St - 15 cones Close the North bound right turn lane of Belle at Broad St - 15 cones



Devices:

- 8 10' Type III Barricades
- 2 6' Type III Barricades
- 7 Type I Block Party barricades
- 12 'Road Closed' signs
- 3 'Do Not Enter' signs
- 1 Diagonal arrow sign (OW-138)
- 2 'No Outlet' signs
- 2 'Road Close Ahead, Local Traffic Only' signs
- 1 'Open to Garage' sign
- 1 Flashing Arrow Panel
- ~ 20 cones

Genoa Park 5-4

Instructions:

Close the West bound curb lane and bike lane of Spring St between 3rd and High - 20 cones



Devices:

- 3 10' Type III Barricades
- 3 6' Type III Barricades
- 7 Type I Block Party barricades
- 9 'Road Closed' signs
- 1 'Do Not Enter' signs
- 2 'Road Closed Ahead, Local Traffic Only' signs
- 2 'No Outlet' Signs
- 1 'Open to garage, Residences, Businesses' sign
- 3 Diagonal arrow sign (OW-138)
- 2 Flashing Arrow Panel
- 1 One Way sign
- 1 'Keep Right' sign
- ~ 170 Cones

Genoa Park 5-5

Instructions:

Close the 2 East bound lanes of Long St between 315 and Hocking - 100 cones
Close the South bound curb lane of Neil Av between Brodbelt and Nationwide - 20 cones
Close the inside (left) Southbound left turn lane of Neil between Brodbelt and Nationwide - 20 cones
Run fencing or bike racks down the center line of McConnell from Nationwide to New Public
42" Grabber cones may be substituted for smaller races. Please consult with City to determine methods

Run cones in a radius at Neil and Spring to direct any traffic to the alley along side Northbank Condos.

~ 20 cones

Close the West bound Left turn lane on Nationwide @ Neil ~10 cones
If there are too many participants to safely use park property only between West and McConnell
then a right lane closure will be needed on Nationwide Blvd. This would include 30 cones,
a Flashing Arrow Panel, and a 'Right Lane Closed Ahead' sign.