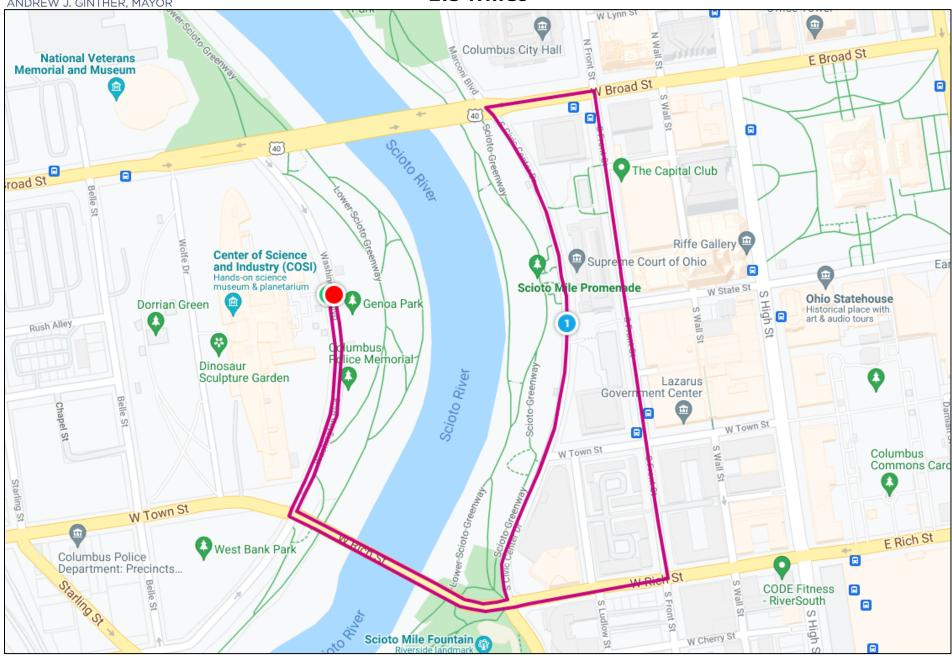


Genoa Park 9 1.5 Miles



Genoa Park 9

Start on Washington Blvd at Genoa Park

Head south on Washington Blvd

Turn left (east) on the Rich/Town Bridge

Turn left (north) on Front St

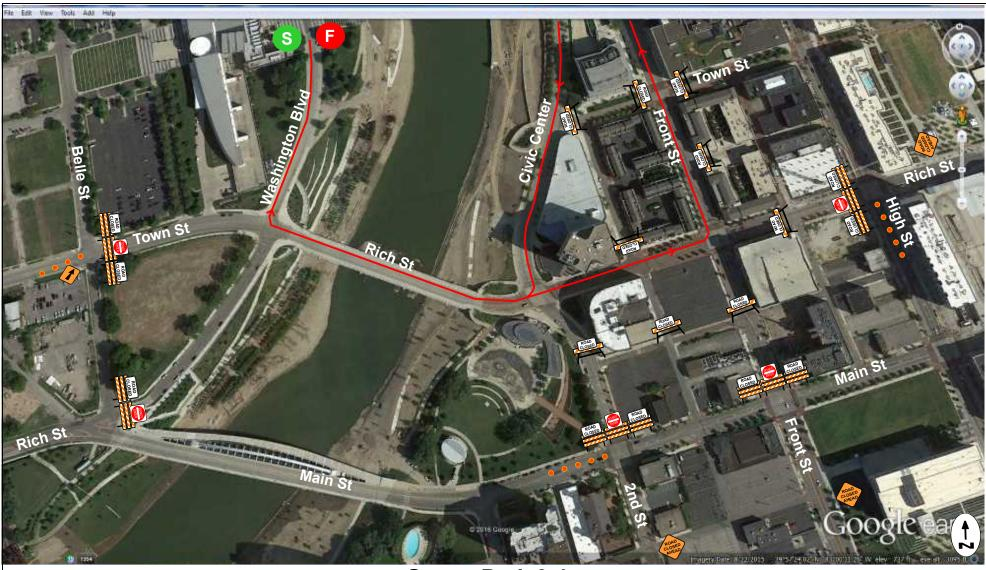
Turn left (west) on Broad St

Turn left (south on Civic Center Dr

Turn right (west) on Rich St

Turn right (north) on Washing Blvd and return to start

Course Capacity: Walking on sidewalk-200 / Road-10,000



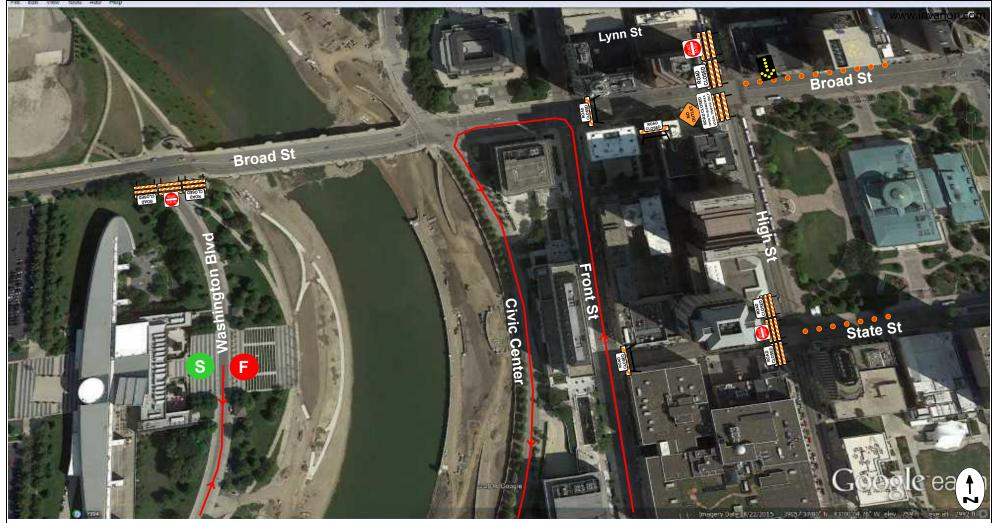
Genoa Park 9-1

Devices:

- 14 10' Type III Barricades
- 18 'Road Closed' signs
- 5 'Do Not Enter' signs
- 3 'Road Closed Ahead' signs
- 9 Type I Block Party barricades
- 1 Diagonal Arrow sign (OW-138)
- ~ 40 Cones

Instructions:

Close the East bound through lane of Town St at Belle St - 10 cones Close the East bound left turn lane of Main St at 2nd St - 10 cones Close North Bound Left Turn Lane of High St @ Rich St - 20 cones




Genoa Park 9-2

Devices:

- 9 10' Type III Barricades
- 8 'Road Closed' signs
- 3 'Do Not Enter' signs
- 1 'No Outlet' sign
- 1 'Road Closed, Open to Businesses,Local Traffic Only' sign
- 3 Type I block Party Barricades
- 1 Flashing Arrow Panel
- ~ 30 Cones

Instructions:

Close the West bound left turn lane of State St at High St - 10 cones Close the West bound curb lane of Broad St between 3rd and High - 20 cones



Genoa Park 9-3

Devices:

- 3 10' Type III Barricades
- 1 Type I Block Party barricades3 'Road Closed' signs

- 1 'Do Not Enter' signs
 1 'Left Lane Closed Ahead' sign
- 1 'Road Closed Ahead' sign
- 1 Flashing Arrow Panel
- ~ 50 Cones

Instructions:

Close the East bound Left lane of Broad St between the railroad and Starling - 20 cones Close the North bound right turn lane of Starling at Broad St - 15 cones Close the North bound right turn lane of Belle at Broad St - 15 cones